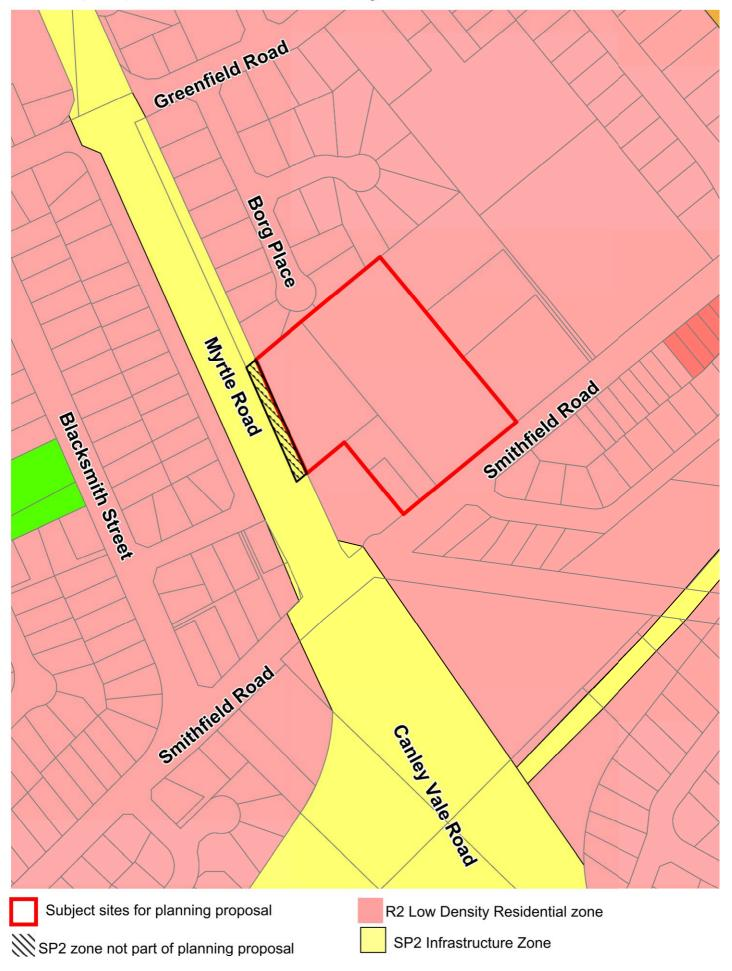
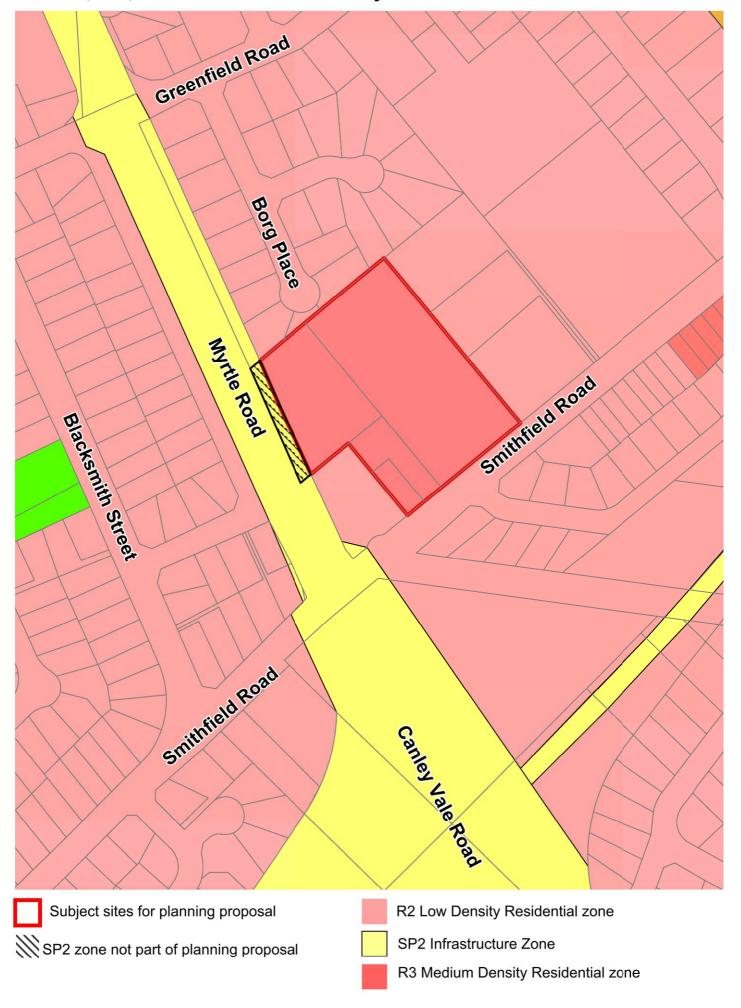
A.1 Land Subject to Planning Proposal



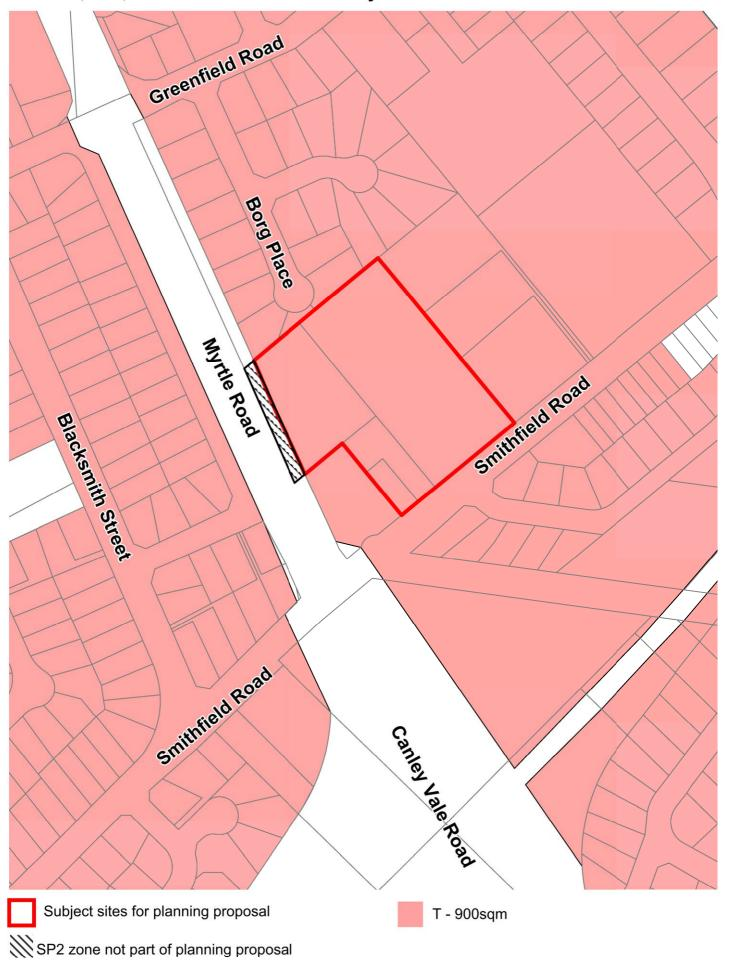
A.2 Current Land Use Zone




A.3 Proposed Land Use Zone



A.4 Current Lot Size for Dual Occ Development Map



A.4 Current Lot Size for Dual Occ Development Map



A.5 Proposed Lot Size for Dual Occ Development Map

